

# PARTNERSHIP FOR LAND USE SCIENCE (Forest-PLUS)

Optical Remote Sensing of Forest Carbon Training Report



January 2015 This publication was produced for review by the United States Agency for International Development and was prepared by Tetra Tech ARD.

Prepared for the United States Agency for International Development, USAID Contract No. AID-386-C-12-00002

Tetra Tech ARD Contacts:

Kit Kernan, Chief of Party (Kit.Kernan@tetratech.com) Gina Green, Senior Technical Advisor/Manager (gina.green@tetratech.com) Lucas Wolf, Project Manager (lucas.wolf@tetratech.com) Tetra Tech ARD P.O. Box 1397 Burlington, VT 05402 Tel: 802-658-3890

# PARTNERSHIP FOR LAND USE SCIENCE (Forest-PLUS)

Optical Remote Sensing of Forest Carbon Training Report

January 2015

DISCLAIMER

The author's views expressed in this publication do not necessarily reflect the views of the United States Agency for International Development or the United States Government.

## **Table of Contents**

BACKGROUND	1
FOREST-PLUS COMPONENT 1 TASK 1 ACTIVITY 1.2.1	1
REMOTE SESNING SOFTWARE MODELS	1
TRAINING DETAILS	2
VENUE AND AGENDA	2
PARTICIPANTS	4
OUTPUTS	4
PRE- AND POST-TRAINING SURVEYS	4
TRAINING HOURS	
TRAINING MANUAL AND DATA SETS	7
APPENDICES	8

## BACKGROUND

## FOREST-PLUS COMPONENT 1 TASK 1 ACTIVITY 1.2.1

This Forest-PLUS activity specifies:

"Improve methodologies to estimate the carbon content of different forest types in India, particularly forest types found in Forest-PLUS' four landscapes, by developing forest carbon estimation models and protocols based on remote sensed data:

- a) Design or adapt software models that convert remote sensed data into carbon estimates.
- b) Integrate remote sensed data with ground-level inventory data, to improve the accuracy of carbon estimates."

MSU has a lead role implementing this activity and is supported by IORA. MSU has developed a series of software models in ERDAS Imagine Spatial Modeler Language (.gmd) to convert optical remote sensing satellite data to forest carbon maps at the landscape scale integrated with ground-level inventory data.

## **REMOTE SESNING SOFTWARE MODELS**

The MSU team, in coordination with IORA, has completed the development of four software models. The models are written in ERDAS Imagine spatial modeler language. A suite of preliminary models preprocesses data to a fractional cover (fC) data product. The first preliminary model converts level 1G Landsat optical data from digital numbers to at-sensor top-of-atmosphere (ToA) reflectance values. This process normalizes data for improved inter-comparison and for large-area analyses that include more than one satellite scene. The ToA model can be modified for use with AWiFS and LISS-III data. The next model converts ToA data sets to a vegetation index using the <sup>1</sup>Modified Soil Area Vegetation 2 (MSAVI2) algorithm. A linear un-mixing model then converts the MSAVI2 data sets to vegetation continuous-fields (VCF) or fraction cover (fC) data set using two pure-pixel end-members of soil and closed canopy vegetation. End-members are user-defined through an area-of-interest (AOI) method using the MSAVI data sets. We have also developed an soil and forest end-member library for Landsat data for the four landscapes which can be used as inputs to the fC model.

Two primary models convert fC data to map carbon values at the pixel level. The first model up- and down-scales a Tier 2 mean value of carbon by the fC value within any particular forest strata. The second model uses plot level carbon and the location of plots to develop an equation based on the relationship between carbon estimates from plot data and the fC value at the same location. The two models map and compute landscape level forest carbon at the pixel-scale (Tier 2 and Tier 3). These two models provide relevant *emission factor data* as input to REDD+ projects.

<sup>&</sup>lt;sup>1</sup> We are testing a number vegetation indices (NDVA, MSAVI2, EVI, Simple 4/3 band ratio) to determine the optimal VI data set that most accurately quantifies forest canopy and/or biomass/carbon for each of the four Forest-PLUS landscapes. The final set of models may therefore, be landscape specific as well. In other words we may deliver four distinct "pre-processing" models, one for each landscape type.

A third model processes multi-temporal fC (or carbon) data sets to compute deforestation and degradation (or carbon fluxes). The primary focus for this model is improved capability for assessing degradation using a finer classification for forest cover than currently used in India (4 classes of forest canopy cover: < 10 %, 10 < 40 %, 40 < 70 %, and >70 %) This model is a measure of activity data. This model provides relevant <u>activity data</u> as input to REDD+ projects.

A fourth model includes a series of computational tools to address common issues particular to use of optical remote sensing data. These include automated cloud-masking, gap-filling, and data mosaic models as well as correction processes for data with high topographic relief and hill-shade/shadow effects.

Model	Name	<b>REDD+</b> Input	Process
Pre-processing	Data normalization (ToA);		DN → ToA
	Vegetation Index (MSAVI2);		ToA $\rightarrow$ MASVI2
	Fractional Cover (fC)		MSAVI2 $\rightarrow$ fC (linear
			unmixing; 2 end-members)
Model 1	Tier 2 Carbon Mapping	Emissions factor	Mean C = Mean fC per stratum;
			up- and down-scale carbon by fC
			deviation from the mean fC
Model 2	Tier 3 Carbon Mapping	Emissions factor	Plot C and fC relationship (OLS
			regression)
Model 3	Deforestation and <i>Degradation</i>	Activity data and	Multi-temporal fC (or Carbon)
		<b>Emission Baselines</b>	analyses
Model 4	Tools for improved optical RS		Cloud masking; gap-filling;
	analyses		mosaic processing, hill-
			shade/shadow correction

 Table 1: MSU Deliverable 1.2.1 - Four Optical RS Software Models

## TRAINING DETAILS

### VENUE AND AGENDA

A seven-day, comprehensive, hands-on, follow-up training to the two-day June 2014 workshop at FSI was given to remote sensing and GIS technicians from the state forestry departments of Karnataka, Madhya Pradesh and Himachal Pradesh. The technicians from Sikkim were unable to attend. The focus of the training was on running a suite of ERDAS models for optical remote sensing data (Landsat, AWiFS, and LISS-III) to map forest carbon at the pixel (or landscape) level. The training was held at Amity University in Noida, Uttar Pradesh from December 5 - 11, 2014, and incorporated two field days as well.

The training included participation from Dr. Sunil Chandra and Dr. Abhay Saxena from FSI as co-trainers along with Jay Samek (MSU) and Atri Shaw (IORA). Mr. Santanu Basu and Mr. Ankit Rawat from IORA also assisted.

Day	Date	General Overview
1	5-Dec-2014	Introduction
		Scientific and theoretical background
		Data sets and data requirements
		• ERDAS Spatial Modeling Language (.gmd)
2	6-Dec-2014	Field Practicum
		Land use and land cover field data collection
3	7-Dec-2014	Pre-processing models
		• DN $\rightarrow$ Radiance $\rightarrow$ Top of Atmosphere Reflectance
		(ToA)
		• Vegetation Indices (VI)
		• Fraction Cover (fC)
4	8-Dec-2014	Field Practicum
		Plot inventory: biomass data collection
5	9-Dec-2014	<u>Tier 2 Carbon Mapping</u>
		Calculating mean values
		Stratification
		Tier 2 Landscape level carbon map
6	10-Dec-2014	Tier 3 Carbon Mapping
		Calculating plot level carbon
		<ul> <li>OLS regression of plot carbon and fC</li> </ul>
		Stratification
		Tier 3 Landscape level carbon map
7	11-Dec-2014	Validation and calibration; Wrap-up
		Calibrating fC
		• Validation – error analysis/confusion matrix (plots and
		hi-res data)
		• Forest-PLUS models 3 and 4 – deforestation/degradation
		& "data improvement" tools

Table 2: Seven day agenda

### PARTICIPANTS

A total of nine (9) participants were trained over the seven day period; three each from HPFD and KFD, two from MSPFD and one staff member from Amity University.

#### **Table 3: Participants**

No	Participant Name	Institution
1	Mr. Rajneesh Kumar	HP Forest Department
2	Mr. Prashant Gautam	HP Forest Department
3	Mr. Amit Rana	HP Forest Department
4	Ms. Aparna Dwivedi	MP Forest Department
5	Mrs. Veena Malviya	MP Forest Department
6	Mr. Mahadevaswamy. B.	Karnataka Forest Department
7	Mr. Palakshaiah. K.S.	Karnataka Forest Department
8	Mr. Boraiah K.T.	Karnataka Forest Department
9	Mr. Abhishek Banerjee	Amity University

## OUTPUTS

### PRE- AND POST-TRAINING SURVEYS

Short pre- and post-training surveys were administered on day 1 and day 7 respectively with the participants. The complete surveys are included in the appendix. Below are summary results from selected questions.

Pre-training survey (n=9):

Q1. Participant experience and knowledge (self assessment) of the following:

1		Remote Se Ind Optical	• •	using Medium-Re	esolution,
	None	Some	Average	Above Ave	Expert
	0	0	3	4	2
2	Geogra	ohic Inform	nation Systems	(GIS) Analyses	
	None	Some	Average	Above Ave	Expert
	0	1	2	4	2
3	Field For	estry – Plo	ot Inventory M	ethods	
	None	Some	Average	Above Ave	Expert
	2	1	5	1	0
4	Method	s for Meas	uring Forest Bi	omass and Carbor	1
	None	Some	Average	Above Ave	Expert
	3	3	3	0	0

## Q2. Level of experience using:

1 ERDAS ImagineNoneSomeAverageExtensive00542ArcMAP					
0 0 5 4 2 ArcMAP	 1	ERDAS Imag	ine		
		None	Some	Average	Extensive
		0	0	5	4
NoneSomeAverageExtensive0126	2	ArcMAP			
0 1 2 6		None	Some	Average	Extensive
		0	1	2	6

Q3. Knowledge of the following terms:

REDD+			
None	Somewhat	Know very well	
1	6	2	
MRV			
None	Somewhat	Know very well	NA
5	2	1	1
REL			
None	Somewhat	Know very well	NA
6	2	0	1
Five Carb	on Pools		
None	Somewhat	Know very well	NA
2	2	2	1
	None 1 MRV None 5 REL None 6 Five Carb None	NoneSomewhat16MRVSomewhatNoneSomewhat52RELSomewhat62Five CarboolsSomewhat	NoneSomewhatKnow very well162MRVNoneSomewhatKnow very well521RELNoneSomewhatKnow very well620Five Carbon Pools

Post-training survey (n=8):

QI. LEVEI	of knowledge and a	skill as a result of the	, uannig.
1	Satellite Remote S Multi-Band Optica		g Medium-Resolution,
	Stayed the	Increased	
	same	Somewhat	Increased Significantly
	0	4	4
2	Geographic Inform	nation Systems (GIS)	Analyses
	Stayed the	Increased	
	same	Somewhat	Increased Significantly
	0	5	3
3	Field Forestry – Pl	ot Inventory Method	ls
	Stayed the	Increased	
	same	Somewhat	Increased Significantly
	1	4	3
4	Methods for Meas	suring Forest Biomas	s and Carbon
	Stayed the	Increased	
	same	Somewhat	Increased Significantly
	0	4	4

Q1. Level of knowledge and skill as a result of the training:

## Q3. Expectations for Training

		Lower	Met	Exceeded
1	Overall knowledge sharing and transfer	0	6	2
2	Remote Sensing Tool	0	5	3
3	Methods for Mapping Forest Carbon Carbon Accounting Principles and	0	7	1
4	Methods	0	6	2
5	Training Format, Modality	0	6	2

e a lot
e a lot
e a lot
e a lot

#### Q5. Knowledge change as a result of training:

#### **TRAINING HOURS**

A total 360 person hours of training were completed with SFD staff under this training (see Table 4)

 Table 4: Training hours total and by gender

Participants	Number	Lab Days	<b>Field Days</b>	Lab Hours	<b>Field Hours</b>	<b>Total Hours</b>
Male	6 (*1)	5 (2)	2	192	84	276
Female	2	5	2	60	24	84
TOTAL	9	5	2	252	108	360

\* One participant from Himachal Pradesh became ill during the training and returned home after the 4<sup>th</sup> day.

#### TRAINING MANUAL AND DATA SETS

Participants were given a training manual as well as data sets from each of the four Forest-PLUS case study sites. A copy of the training manual is included with this document. The training manual includes a description of the sample data sets on the USB flash drives that each participant was given.

## APPENDICES

- 1. Agenda
- 2. Sign in sheet
- 3. Pre-Training surveys
- 4. Post-Training surveys
- 5. Pictures
- 6. Forest Type Mapping (FSI) Presentation
- 7. Participant: June (FSI) & December (Amity U) Trainings



**Optical Remote Sensing Workshop / Training** 

#### Co-development of Remote Sensing Protocols for Forest Carbon Mapping

Date: Venue: December 5-11, 2014

Amity University, Noida, Uttar Pradesh

#### DRAFT AGENDA

Day	Date	General Overview
1	5-Dec-2014	Introduction     Scientific and theoretical background     Data sets and data requirements     ERDAS Spatial Modeling Language (.gmd)
2	6-Dec-2014	Field Practicum     Land use and land cover field data collection
3	7-Dec-2014	Pre-processing models         • DN → Radiance → Top of Atmosphere         Reflectance (ToA)         • Vegetation Indices (VI)         • Fraction Cover (fC)
4	8-Dec-2014	Field Practicum     Plot inventory: biomass data collection
5	9-Dec-2014	Tier 2 Carbon Mapping <ul> <li>Calculating mean values</li> <li>Stratification</li> <li>Tier 2 Landscape level carbon map</li> </ul>
6	10-Dec-2014	Tier 3 Carbon Mapping         • Calculating plot level carbon         • OLS regression of plot carbon and fC         • Stratification         • Tier 3 Landscape level carbon map
7	11-Dec-2014	Validation and calibration; Wrap-up         • Calibrating fC         • Validation – error analysis/confusion matrix (plots and hi-res data)         • Forest-PLUS models 3 and 4 – deforestation/degradation & "data improvement" tools



#### DAILY AGENDAS (pg.1)

#### Day 1: 5-Dec-2014

09:00 - 09:30	Sign in
09:30 - 10:00	Welcome and Introductions
10:00 - 10:15	Pre-Training Survey Questionnaire
10:15 - 10:30	Seven Day Training Overview - Jay Samek (MSU) and Swapan
	Mehra (IORA)
10:30 - 11:00	coffee / tea break
11:00 - 12:00	Basic training in using ERDAS Imagine – Jay Samek (MSU)
12:00 - 13:00	Lunch
13:00 - 14:30	Remote Sensing of Forest Carbon (Part 1) - Dr. Sunil Chandra (FSI),
	Jay Samek (MSU) and Atri Shaw (IORA)
	- Principles: Scientific and Theoretical background
14:30 - 15:30	Remote Sensing of Forest Carbon (Part 2) - Dr. Sunil Chandra (FSI),
	Jay Samek (MSU) and Atri Shaw (IORA)
	- Data set requirements
15:30 - 16:00	coffee / tea break
16:00 - 17:00	ERDAS Imagine Spatial Modeler Language – Jay Samek (MSU)

#### Day 2: 6-Dec-2014

09:00 - 09:30	Sign in
09:00 - 12:00	Field Practicum I: Land Use and Land Cover Data – (IORA/MSU)
12:00 - 13:00	lunch in the field
13:00 - 17:00	Field Practicum I continued



#### DAILY AGENDAS (pg.2)

#### Day 3: 7-Dec-2014

09:00 - 09:30	Sign in
09:30 - 10:00	Data Pre-Processing Models (Presentation) – Jay Samek (MSU)
10:00 - 10:45	Model 1 Practicum: DN → Radiance → TOA Reflectance
10:45 - 11:15	coffee / tea break
11:15 - 12:00	Vegetation Indices (Presentation) – TBD (IORA)
12:00 - 13:00	Lunch
13:00 - 14:00	Model 2 Practicum (VI's)
14:00 - 14:30	Fraction Cover (Vegetation Continuous Fields) – Jay Samek (MSU)
14:30 - 15:00	coffee / tea break
15:00 - 17:00	Model 3 Practicum (fC)

#### Day 4: 8-Dec-2014

09:00 - 09:30	Sign in
09:00 - 12:00	Field Practicum II: Plot Inventory Data
12:00 - 13:00	lunch in the field
13:00 - 17:00	Field Practicum II continued



#### DAILY AGENDAS (pg.3)

#### Day 5: 9-Dec-2014

09:00 - 09:30	Sign in
09:30 - 10:30	Stratification (Presentation) – TBD (FSI/IORA/MSU)
10:30 - 11:00	coffee / tea break
11:00 - 12:00	Practicum - Forest Carbon DMS   Plot Sample Design & Mean Carbon
12:00 - 13:00	Lunch
13:00 - 13:30	Mapping Tier 2 Carbon – Method 1 (Presentation) – Jay Samek (MSU)
13:30 - 14:30	Model 4 Practicum (Mapping Tier 2 Carbon)
14:30 - 15:00	coffee / tea break
15:00 - 17:00	Model 4 Practicum continued (Mapping Tier 2 Carbon)

#### Day 6: 10-Dec-2014

09:00 - 09:30	Sign in
09:30 - 10:30	Tier 3 Carbon Mapping (Presentation) – Jay Samek (MSU)
10:30 - 11:00	coffee / tea break
11:00 - 12:00	Practicum: Plot Carbon to fC Value Relationships
12:00 - 13:00	Lunch
13:00 - 14:30	Model 5 Practicum (Mapping Tier 3 Carbon)
14:30 - 15:00	coffee / tea break
15:00 - 17:00	Model 5 Practicum continued (Mapping Tier 3 Carbon)



# USAID INDIA

#### DAILY AGENDAS (pg.4)

#### Day 7: 11-Dec-2014

09:00 - 09:30	Sign in
09:30 - 10:30	Calibration and Validation - Dr. Sunil Chadra (FSI), Jay Samek (MSU)
10:30 - 11:00	coffee / tea break
11:00 - 12:00	Forest-PLUS RS Models No 3 and No 4 - Jay Samek (MSU), TBD
	(IORA)
12:00 - 13:00	Lunch
13:00 - 14:30	Special conditions: cloud, topography, deciduous forests
14:30 - 15:00	coffee / tea break
15:00 - 16:00	Discussion
16:00 - 16:30	Post-Training Survey Questionnaire
16:30 - 17:00	Presentation of Certificates

#### TRAINERS:

- Dr. Sunil Chandra (FSI)
- Mr. Swapan Mehra (Forest-PLUS IORA)
- Dr. David L. Skole (Forest-PLUS MSU)
- Mr. Jay Samek (Forest-PLUS MSU)
- Ms. Atri Shaw (Forest-PLUS IORA)
- Mr. Santanu Basu (Forest-PLUS IORA)
- Mr. Ashwin A. S. (Forest-PLUS IORA)

	FROM THE AMERICAN PEOPLE	INDIA	
	CONTRACTO PARA DO MILION DOCUMENTO	Use Science (Forest-PLUS) P	rogram
		e Sensing Workshop / Training	t Carbon
	Co-development of Rem	ote Sensing Protocols for Fores Mapping	st Carbon
Date	December 5, 201	4	
Ven	ue: Amity University,	Noida	
	AT	TENDANCE SHEET	
SI.N	No Name	Designation, Organisation	Signature
1	Mr. Subhash Chandra		
2	Mr. Varghese Paul	USAID	Vanc
3	Dr. Christopher Kernan	Forod - PLUS	Topla
4	Mr. Swapan Mehra	TORO Eleloques	Supt
5	Dr. David Skole	TORA Ellelogues Michigan State Voirergitz	Saistel
6	Mr. Jay Samek	michige State Univ.	Jay & Son
7	Prof. B.K.P. Sinha	AJN'SOR CERMSA	Pastin Pastin
8	Mr. Popli	Consultant ASMRSD	Pope
9	Mr. Santanu Basu	Sr. Manager	Salt.
1	0 Ms. Atri Shaw	Manager, RSI GIS IORA Ecological Solution	a Shaw.

SI.No Name Designation, Signature Organisation 11 Mr. Ankit Rawat Forestry & GISCoordint I ORAFECOLOgical RANKE FOREET OFFICER ICT CENTE KARANYA Blowon, Bengabore. 12 Mr. Mahadevswamy B GIS Such St. JCT unter, Mr. Palakshawarappa K 5 13 KFD, Avery about as Helles-hereavery Engal or, country Range Forest officer, 14 Mr. Boraiya Agumbe Range, Megaravalli Boraiah K.T. shimoya Dist., Karnataka. SENIOR GIS PROFESSION AL 15 Mr. Rajneesh Kumar H.P FOREST DEPT Shimly -HA GITS Profesional 16 Mr. Amit Rana wit H. P FORCET Delpt, smilla Rave GIS PROFISIONAL 17 Mr. Prashant Gautam H.P. Form Dept. Shink MPFD IT 18 Ms. Aparna Dwivedi RS Analyst MPPDIIT 19 Ms. Veena Malviya GIS specialist Mr. SOUMITRI DAS 20 USAID Foruby specialit Charl Crowner of Frich Repeter call, Luckeni Mr. C.P. GIOYAL 21 cfgnyel@gmil.com hylder She Goel 19, 100 RIGIS 22 23 24 2

Optical Remote Sensing of Forest Carbon Training | 15



Optical Remote Sensing Workshop / Training

#### Co-development of Remote Sensing Protocols for Forest Carbon Mapping

Date: Venue: December6, 2014 Amity University, Noida

#### ATTENDANCE SHEET

SI.No	Name	Designation, Organisation	Signature
1	Mr. Mahadevswamy	KFD	B. C. C. bu furf.
2	Mr. Palakshawarappa loh K.S	KFD	1 energ
3	Mr. Boraiya Boraiah, K.T.	KFD	Machen.
4	Mr. Rajneesh Kumar	HPFD	Chry
5	Mr. Amit Rana	HPFD	Amit Rare
6	Mr. Prashant Gautam	HPFD	Powlom_
7	Ms. AparnaDwivedi	MPFD	Aliasnoa
8	Ms. VeenaMalviya	MPFD	Shelp
9	Mr. SantanuBasu	IORA Ecological Solutions	Sant .
10	Ms. Atri Shaw	IORA Ecological Solutions	Jahano.
11	Mr. Ankit Rawat	IORA Ecological Solutions	gikit
12	Mr. Jay Samek	MSU	Jay & Sant
13	Mr. Abhishek Baneyjee	Research Scholm Amily University	A.
14	0	0 0	
15			
16			



**Optical Remote Sensing Workshop / Training** 

#### Co-development of Remote Sensing Protocols for Forest Carbon Mapping

Date: Venue: December 7, 2014 Amity University, Noida

#### SI.No Name Designation, Signature Organisation Mr. Mahadevswamy KFD 1 Robal Mr. Palakshawarappa iok K.C KFD 1 Acht 2 Mr. Boraiya Boraiah, K.T. KFD At1 3 Mr. Rajneesh Kumar HPFD 4 Mr. Amit Rana HPFD Lans 5 Mr. Prashant Gautam HPFD 6 Ms. AparnaDwivedi MPFD 7 Ms. VeenaMalviya MPFD 8 Mr. SantanuBasu **IORA** Ecological 9 Solutions Ms. Atri Shaw IORA Ecological 10 Solutions Mr. Ankit Rawat **IORA Ecological** 11 Solutions Mr. Jay Samek MSU 12 Dr. Sunil Chandra FSI 13 Mr. AbhaySaxena FSI 14 P.G. Stydent, Amity Universal M. Tech Otuden + Amity University Research Schigle Mr Ankit Gupta 15 This Mr. Anket Jackon (244) sade 16 17. Mr. Abbishek Banegue Amity University

#### ATTENDANCE SHEET



**Optical Remote Sensing Workshop / Training** 

Co-development of Remote Sensing Protocols for Forest Carbon Mapping

Date: Venue:

Amity University, Noida

December 8, 2014

#### ATTENDANCE SHEET

SI.No	Name	Designation, Organisation	Signature
1	Mr. Mahadevswamy , B	KFD	R. A. Columpte
2	Mr. Palakshawarappa tol Ks	KFD	Participa
3	Mr. Boraiah K.T.	KFD	Dephinen.
4	Mr. Rajneesh Kumar	HPFD	8Am
5	Mr. Amit Rana	HPFD	Amit Rone
6	Mr. Prashant Gautam	HPFD	Proshert
7	Ms. AparnaDwivedi	MPFD	Alpart
8	Ms. VeenaMalviya	MPFD	Predly
9	Mr. SantanuBasu	IORA Ecological Solutions	
10	Ms. Atri Shaw	IORA Ecological Solutions	Ahano.
11	Mr. Ankit Rawat	IORA Ecological Solutions	dukit
12	Mr. Jay Samek	MSU	man
13	Dr. Abhay Saxena Mr. Abhishek Baneziju	FSI .	glance
14	Mr. Abhishek Banezijee	ALGERS	An
15	1. P. Popul	ASNRSD	IP.a:-
16			1.1.



## USAID INDIA

#### Partnership for Land Use Science (Forest-PLUS)Program

## **Optical Remote Sensing Workshop / Training**

Co-development of Remote Sensing Protocols for Forest Carbon Mapping

Date: Venue: December 9, 2014 Amity University, Noida

#### ATTENDANCE SHEET

SI.No	Name	Designation, Organisation	Signature
1	Mr. Mahadevswamy -B	KFD	B. c. b lupby
2	Mr. Palakshawarappa haly Kt	KFD	Ropins ()
3	Mr. Boraiya Boraiah K.T.	KFD	Develop 61.
4	Mr. Rajneesh Kumar	HPFD	Cothing
5	Mr. Amit Rana	HPFD	AmitRane
6	Mr. Prashant Gautam	HPFD	Sich - Here
7	Ms. AparnaDwivedi	MPFD	Apaman
8	Ms. VeenaMalviya	MPFD	Andia
9	Mr. SantanuBasu	IORA Ecological Solutions	ping
10	Ms. Atri Shaw	IORA Ecological Solutions	Rhens.
11	Mr. Ankit Rawat	IORA Ecological Solutions	Sukit
12	Mr. Jay Samek	MSU	Imples
13	Dr. Abhay Saxena	FST	1 Bantre
14	Mr. Abhishek Banerjee	AIGERS	AR.
15	Mr. Abhiehek Banerjee 1. P. Po Ph.	ASNRSO	1 RB2
16			11-



## USAID INDIA

## Partnership for Land Use Science (Forest-PLUS)Program

## **Optical Remote Sensing Workshop / Training**

Co-development of Remote Sensing Protocols for Forest Carbon Mapping

Date: Venue: December 10, 2014 Amity University, Noida

#### ATTENDANCE SHEET

SI.No	Name	Designation, Organisation	Signature
1	Mr. Mahadevswamy, ß	KFD	B. Maho durality.
2	Mr. Palakshawarappa inh k s	KFD	fabrille 1
3	Mr. Boraiya 1 ab . 15 5	KFD	Degener .
4	Mr. Rajneesh Kumar	HPFD	ans
5	Mr. Amit Rana	HPFD	Amil Rang
6	Mr. Prashant Gautam	HPFD	
7	Ms. AparnaDwivedi	MPFD	Aler
8	Ms. VeenaMalviya	MPFD	1 en
9	Mr. SantanuBasu	IORA Ecological Solutions	000
10	Ms. Atri Shaw	IORA Ecological Solutions	Alpene.
11	Mr. Ankit Rawat	IORA Ecological Solutions	Subit
12	Mr. Jay Samek	MSU ,	Im
13			Quit
14			
15			
16			



#### **Optical Remote Sensing Workshop / Training**

Co-development of Remote Sensing Protocols for Forest Carbon Mapping

Date: Venue: December 11, 2014 Amity University, Noida

SI.No	Name	Designation, Organisation	Signature
1.	Mr. Mahadevswamy .B	KFD	Robalinder
2	Mr. Palakshawarappa	KFD	Robert 1
3	Mr. Boraiya an K-7	KFD	Bylan.
4	Mr. Rajneesh Kumar	HPFD	Cions
5	Mr. Amit Rana	HPFD	Amit Rave
6	Mr. Prashant Gautam	HPFD	
7	Ms. AparnaDwivedi	MPFD	Apasson
8	Ms. VeenaMalviya	MPFD	Delij
9	Mr. SantanuBasu	IORA Ecological Solutions	0.0
10	Ms. Atri Shaw	IORA Ecological Solutions	Berne
11	Mr. Ankit Rawat	IORA Ecological Solutions	dilit
12	Mr. Jay Samek	MSU	June
13	Mr Abhishek Banenjee	Amily University	A
14	Mr Abhishek Baneyjee CPhyce	UPES	Cey
15			Y
16			

#### ATTENDANCE SHEET

EODFET DI US M	
Bhopal Madhya Pra	RAINING IN REMOTE SENSING OF FOREST CARBON adesh   5 - 11 December 2014
	PRE-TRAINING SURVEY
INSTRUCTIONS: PLE	EASE COMPLETE ALL QUESTIONS BELOW.
mark	elow please indicate your level of experience and knowledge with a 🖌
	Some Average Above Average Expert
	ation Systems (GIS) Analyses
None	SomeAverageAbove AverageExpert
- Field Forestry - Plot	t Inventory Methods
None	SomeAverageAbove AverageExpert
Methods for Measuri	ing Forest Biomass and Carbon
None	SomeAverageExpert
2. For each softwar mark	re item listed below please indicate your level of experience with a $\checkmark$
	NoneSomeAverageExtensive
ArcMAP	NoneSomeAverageExtensive
	below please describe what your expectations are from the training.
9 ann	techniques, Broman estimation, etc.

a)b)	terests related to geospatial analyses and est carbon that you would like to see covered in this training.	4. Please list 2 or 3 specific interests related to geospatial analyses and measuring/monitoring of forest carbon that you would like to see covered in this training.         a)	<ul> <li>4. Please list 2 or 3 specific interests related to geospatial analyses and measuring/monitoring of forest carbon that you would like to see covered in this training.</li> <li></li></ul>
a)b)	edge of the following terms with a < mark None Somewhat Know very well None Somewhat Know very well	a)	a)
C)  S. Please indicate your knowledge of the following terms with a < mark  REDD+ None Somewhat Know very well  MRV None Somewhat Know very well  REL None Somewhat Know very well  The five pools of carbon in forests None Somewhat Know very well  6. In your current position will you be supporting State Level of the following terms with a < mark	edge of the following terms with a < mark <table>         None       Somewhat       Know very well         None       Somewhat       mark         None       Somewhat       Somewhat         None       Somewhat       None         None       Somewhat       Somewhat         None       Somewhat       None         None       Somewhat       None         None       Somewhat       None         None       Somewhat       None         None       Somewhat</table>	c) 5. Please indicate your knowledge of the following terms with a < mark   REDD+	c) 5. Please indicate your knowledge of the following terms with a < mark   REDD+
C]  S. Please indicate your knowledge of the following terms with a < mark  REDD+ None Somewhat Know very well  MRV None Somewhat Know very well  REL None Somewhat Know very well  The five pools of carbon in forests None Somewhat Know very well  6. In your current position will you be supporting State Level of the following terms with a < mark	edge of the following terms with a < mark <table>         None       Somewhat       Know very well         None       Somewhat       mark         None       Somewhat       Know very well         None       Somewhat       mark         None       Somewhat       Know very well         None       Somewhat       mark         None       Somewhat       Know very well         None       Somewhat       Know v</table>	c) 5. Please indicate your knowledge of the following terms with a < mark   REDD+	c) 5. Please indicate your knowledge of the following terms with a < mark   REDD+
REDD+      None      Somewhat      Know very well         MRV      None      Somewhat      Know very well         REL      None      Somewhat      Know very well         The five pools of carbon in forests      None      Somewhat      Know very well         6. In your current position will you be supporting State Level official to the supporting State Level official to the supporting State Level official to the support of the supp	None Somewhat Know very well None Somewhat Know very well None Somewhat Know very well None Somewhat Know very well vou be supporting State-Level efforts to measure, monitor	REDD+	REDD+      None      Somewhat      Know very well         MRV      None      Somewhat      Know very well         REL      None      Somewhat      Know very well         The five pools of carbon in forests      None      Somewhat      Know very well         6. In your current position will you be supporting State-Level efforts to measure, monitor and report forest carbon (<)?
REDD+      None      Somewhat      Know very well         MRV      None      Somewhat      Know very well         REL      None      Somewhat      Know very well         The five pools of carbon in forests      None      Somewhat      Know very well         6. In your current position will you be supporting State Level official to the supporting State Level official to the supporting State Level official to the support of the supp	None Somewhat Know very well None Somewhat Know very well None Somewhat Know very well None Somewhat Know very well vou be supporting State-Level efforts to measure, monitor	REDD+	REDD+      None      Somewhat      Know very well         MRV      None      Somewhat      Know very well         REL      None      Somewhat      Know very well         The five pools of carbon in forests      None      Somewhat      Know very well         6. In your current position will you be supporting State-Level efforts to measure, monitor and report forest carbon (<)?
MRV       Somewhat       Know very well         MRV       None       Somewhat       Know very well         REL       None       Somewhat       Know very well         The five pools of carbon in forests       None       Somewhat       Know very well         6. In your current position will you be supporting State Level of the support of the suport of the support of the s	<ul> <li>None Somewhat Know very well</li> <li>None Somewhat Know very well</li> <li>None Somewhat Know very well</li> <li>you be supporting State-Level efforts to measure, monitor</li> </ul>	MRV	MRV      None      Somewhat      Know very well         MRV      None      Somewhat      Know very well         REL      None      Somewhat      Know very well         The five pools of carbon in forests      None      Somewhat      Know very well         6. In your current position will you be supporting State-Level efforts to measure, monitor and report forest carbon (~)?      No      Yes         7. If you were at the initial introductory training at FSI, Dehra Dun, in June 2014, please comment on the utility of the first training and what you here to be support to be s
REL       Somewhat       Know very well         The five pools of carbon in forests       None       Somewhat       Know very well         6. In your current position will you be supporting State Level of the support of the super of the support of the s	None Somewhat Know very well None Somewhat Know very well you be supporting State-Level efforts to measure, monitor	REL       None       Somewhat       Know very well         The five pools of carbon in forests       None       Somewhat       Know very well         6. In your current position will you be supporting State-Level efforts to measure, monitor and report forest carbon (*)?       No       No       Yes         7. If you were at the initial introductory training at FSI, Dehra Dun, in June 2014, please comment on the utility of the first training and what you here to be       In June 2014, please	REL       None       Somewhat       Know very well         The five pools of carbon in forests       None       Somewhat       Know very well         6. In your current position will you be supporting State-Level efforts to measure, monitor and report forest carbon (*)?       No       Yes         7. If you were at the initial introductory training at FSI, Dehra Dun, in June 2014, please comment on the utility of the first training and what you here to be support to be suppor
The five pools of carbon in forests None Somewhat Know very well  6. In your current position will you be supporting State Level official and a first second state seco	None Somewhat Know very well you be supporting State-Level efforts to measure, monitor	None Somewhat Know very well     The five pools of carbon in forests None Somewhat Know very well     6. In your current position will you be supporting State-Level efforts to measure, monitor     and report forest carbon (~)?     No Yes     7. If you were at the initial introductory training at FSI, Dehra Dun, in June 2014, please     comment on the utility of the first training and what you home to be	None Somewhat Know very well     The five pools of carbon in forests None Somewhat Know very well     6. In your current position will you be supporting State-Level efforts to measure, monitor     and report forest carbon (~)?     No Yes     7. If you were at the initial introductory training at FSI, Dehra Dun, in June 2014, please     comment on the utility of the first training and what you here to be
The five pools of carbon in forests None Somewhat Know very well     6. In your current position will you be supporting State Level office to be	None Somewhat Know very well you be supporting State-Level efforts to measure, monitor	The five pools of carbon in forestsNoneSomewhatKnow very well 6. In your current position will you be supporting State-Level efforts to measure, monitor and report forest carbon (~)?NoYes 7. If you were at the initial introductory training at FSI, Dehra Dun, in June 2014, please comment on the utility of the first training and what you home to be	The five pools of carbon in forestsNoneSomewhatKnow very well 6. In your current position will you be supporting State-Level efforts to measure, monitor and report forest carbon (~)?NoYes 7. If you were at the initial introductory training at FSI, Dehra Dun, in June 2014, please comment on the utility of the first training and what you here to be
6. In your current position will you be supporting State-Level efforts to measure, monitor and report forest carbon (√)?		No Yes 7. If you were at the initial introductory training at FSI, Dehra Dun, in June 2014, please comment on the utility of the first training and what you have been to be	No Yes 7. If you were at the initial introductory training at FSI, Dehra Dun, in June 2014, please comment on the utility of the first training and what you here to be
6. In your current position will you be supporting State-Level efforts to measure, monitor and report forest carbon (*)?		No Yes 7. If you were at the initial introductory training at FSI, Dehra Dun, in June 2014, please comment on the utility of the first training and what you have been to be	No Yes 7. If you were at the initial introductory training at FSI, Dehra Dun, in June 2014, please comment on the utility of the first training and what you have been to be
	No 🖌 Yes	No Yes 7. If you were at the initial introductory training at FSI, Dehra Dun, in June 2014, please comment on the utility of the first training and what you have been to be	No Yes 7. If you were at the initial introductory training at FSI, Dehra Dun, in June 2014, please comment on the utility of the first training and what you bene to be
	10 105	7. If you were at the initial introductory training at FSI, Dehra Dun, in June 2014, please comment on the utility of the first training and what you have to be	7. If you were at the initial introductory training at FSI, Dehra Dun, in June 2014, please comment on the utility of the first training and what you becaute be
7. If you were at the initial introductory training at FSI, Dehra Dun, in June 2014, please comment on the utility of the first training and what you have to be	ductory training at DOL D. L.		
NAME PALAKSHAIAH KS			
Thank you for taking time to attend this seven day tradules. We have	2- 3	NAME PALAKSHAIAH KS	NAME: PALAKSHAIAH KS
will do everything possible to make this training. We know you time is valuable and we	this seven day realizing the barries of the barries	Thank you for taking time to attend this seven day training. We have	Thank you for taking time to attend this seven day training. We have
in the everything parasitive to make this training useful to you professionally and personally.	this seven day realizing We because it is a seven day to be a seven day of the because of the be	NAME: PALAKSHAIAH K S Thank you for taking time to attend this seven day training. We know you time is valuable and we will do everything possible to make this training useful to you professionally and personally.	Thank you for taking time to attend this seven day training. We have
Sincerely, The Forest-PLUS Training Team	this seven day realizing We because it is a seven day to be a seven day of the because of the be	Thank you for taking time to attend this seven day training. We know you time is valuable and we will do everything possible to make this training useful to you professionally and personally. Sincerely,	Thank you for taking time to attend this seven day training. We know you time is valuable and we will do everything possible to make this training useful to you professionally and personally. Sincerely,

	USAID INDIA
	FROM THE AMERICAN PEOPLE
	FOREST-PLUS TRAINING IN REMOTE SENSING OF FOREST CARBON Bhopal Madhya Pradesh   5 - 11 December 2014
	PRE-TRAINING SURVEY
	INSTRUCTIONS: PLEASE COMPLETE ALL QUESTIONS BELOW.
	1. For each item below please indicate your level of experience and knowledge with a ✓ mark
	Satellite Remote Sensing Analysis using Medium-Resolution, Multi-Band Optical Data
	NoneSomeAverageAbove AverageExpert
- L.	Geographic Information Systems (GIS) Analyses
	NoneSomeAverageAbove AverageExpert
	Field Forestry - Plot Inventory Methods
	None Average Above Average Expert
	Methods for Measuring Forest Biomass and Carbon
	NoneSopreAverageAbove AverageExpert
	2. For each software item listed below please indicate your level of experience with a 🗸
	mark
	ERDAS Imagine None Some Average Extensive
	ArcMAP None Some Average Extensive
	3. Using the space below please describe what your expectations are from the training.
	Leaven New Technological methods from High
	to medium Replation Satellite Imogenies.
	(mutispectoral & Hyperspectral data. P)eye
	Teach us about optical Remote sensing

FROM THE AMERICAN PEOPLE 4. Please list 2 or 3 specific interests related to geospatial analyses and measuring/monitoring of forest carbon that you would like to see covered in this training. Telh mighel abr 10% Remote Centine al b) Ruch Pag chan 1000 0 GIV ROVO 5. Please indicate your knowledge of the following terms with a ✓ mark REDD+ Nane Somewhar Know very well Know very well Somewhat MRV None None Somewhat Know very well REL Somewhat Know very well None The five pools of carbon in forests 6. In your current position will you be supporting State-Level efforts to measure, monitor and report forest carbon (\*)? No 7. If you were at the initial introductory training at FSI, Dehra Dun, in June 2014, please comment on the utility of the first training and what you hope to learn as a continuation in this training. eenig ave AMIT RANA AMIT RANA NAME: Thank you for taking time to attend this seven day training. We know you time is valuable and we will do everything possible to make this training useful to you professionally and personally. Sincerely, The Forest-PLUS Training Team

FROM THE AMERICAN PEOPLE
FOREST-PLUS TRAINING IN REMOTE SENSING OF FOREST CARBON Bhopal Madhya Pradesh   5 – 11 December 2014
PRE-TRAINING SURVEY
INSTRUCTIONS: PLEASE COMPLETE ALL QUESTIONS BELOW.
A STATE OF
1. For each item below please indicate your level of experience and knowledge with a 🗸 mark
Satellite Remote Sensing Analysis using Medium-Resolution, Multi-Band Optical Data
NoneAverageAbove AverageExpert
Geographic Information Systems (GIS) Analyses
None Some Average Babove Average Expert
Field Forestry - Plot Inventory Methods
NoneSomeAverageAbove AverageExpert
Methods for Measuring Forest Biomass and Carbon
NoneSomeAverageAbove AverageExpert
2. For each software item listed below please indicate your level of experience with a 🗸 mark
ERDAS Imagine None Some Average Extensive
_ArcMAPNoneSomeAverageExtensive
3. Using the space below please describe what your expectations are from the training.
Learn theoretically and hands on training related to analysing
satellite remote sensing data, collating with field level land use land
cover and modelling. Be well versed with ERDAS I magine and
Asi Map.

FROM THE AMERICAN PEOPLE
<ol> <li>Please list 2 or 3 specific interests related to geospatial analyses and measuring/monitoring of forest carbon that you would like to see covered in this training.</li> </ol>
a) Measuring carbon biomass in Forest - plot inventory
b) Knowing the different modellings to extinential Carbon at landwape hist.
c) To expere myseld to different gis analysis [different sittions]
5. Please indicate your knowledge of the following terms with a ✓ mark REDD+NoneSomewhatKnow very well
MRVNone Somewhat Know very well
REL None Somewhat Know very well
The five pools of carbon in forests None Somewhat Know very well
6. In your current position will you be supporting State-Level efforts to measure, monitor
and report forest carbon (*)?
NoYes
<ol><li>If you were at the initial introductory training at FSI, Dehra Dun, in June 2014, please comment on the utility of the first training and what you hope to learn as a continuation in this training.</li></ol>
Not attended
NAME: BORALAH, K.T.
Thank you for taking time to attend this seven day training. We know you time is valuable and we will do everything possible to make this training useful to you professionally and personally.
Sincerely,
The Forest-PLUS Training Team

	INDIA
4. Please list 2 or 3 specific intere	sts related to geospatial analyses and
	arbon that you would like to see covered in this training.
a)	
b)	
c)	
	e of the following terms with a 🗸 mark
REDD+	None Somewhat Know very well
MRV	None Somewhat Know very well
REL	None Somewhat Know very well
The five pools of carbon in forests	None Somewhat Know very well
6. In your current position will yo and report forest carbon (*)?	u be supporting State-Level efforts to measure, monitor
comment on the utility of the first	ictory training at FSI, Dehra Dun, in June 2014, please training and what you hope to learn as a continuation in gentern/module for eschahe in GROPS
NAME: MAHADEVASWA	HMY.B
Thank you for taking time to attend will do everything possible to make	this seven day training. We know you time is valuable and we this training useful to you professionally and personally.
Sincerely,	
The Forest-PLUS Training Team	
1 1 1 1 1 1 1 1 1 1 1 1 1 1 1 1 1 1 1	

	FOREST-PLUS TRAINING IN REMOTE SENSING OF FOREST CARBON
	Bhopal Madhya Pradesh   5 – 11 December 2014
	PRE-TRAINING SURVEY
	INSTRUCTIONS: PLEASE COMPLETE ALL QUESTIONS BELOW.
	<ol> <li>For each item below please indicate your level of experience and knowledge with a  mark</li> </ol>
-	Satellite Remote Sensing Analysis using Medium-Resolution, Multi-Band Optical Data
	NoneAverageAbove AverageExpert
	Geographic Information Systems (GIS) Analyses
	NoneSomeAverageAbove AverageExpert
	Field Forestry – Plot Inventory Methods
	NoneSomeAverageAbove AverageExpert
	Methods for Measuring Forest Biomass and Carbon
	None Some Average Above Average Expert
	<ol> <li>For each software item listed below please indicate your level of experience with a           mark</li></ol>
	ERDAS Imagine None Some Average Extensive
	ArcMAP None Some Average Extensive
	3. Using the space below please describe what your expectations are from the training.
	- wish to learn methods of colom entimeter
	and writting the deriging the modules
	for entraction of unprinter functionager

1	
	FROM THE AMERICAN PEOPLE
	FOREST-PLUS TRAINING IN REMOTE SENSING OF FOREST CARBON Bhopal Madhya Pradesh   5 – 11 December 2014
	DDE TRAINING CHONEN
1.5	INSTRUCTIONS: PLEASE COMPLETE ALL QUESTIONS BELOW.
	AND CHORE FLEXAL COMPLETE ALL QUESTIONS BELOW.
	1. For each item below please indicate your level of experience and knowledge with a ✓ mark
	Satellite Remote Sensing Analysis using Medium-Resolution, Multi-Band Optical Data
	NoneSomeAverageAbove AverageExpert
	Geographic Information Systems (GIS) Analyses
	None Some Average Above Average Expert
	Field Forestry – Plot Inventory Methods
	NoneSomeAverageAbove AverageExpert
	Methods for Measuring Forest Biomass and Carbon
-	NoneSomeAverageAbove AverageExpert
	2. For each software item listed below please indicate your level of experience with a ✓ mark
1	ERDAS Imagine None Average
	ArcMAP None Some Average Extensive
	3. Using the space below please describe what your expectations are from the training.
	My expratation from this training is contined
	the MSAVI with LISS-3 and LISS-4 also and
	How we can use WV-2 Multispectral data
	for this analysis also.
1	

_	
	4. Please list 2 or 3 specific interests related to geospatial analyses and measuring/monitoring of forest carbon that you would like to see covered in this training.
	a) Model fun with LISS-3 and LISS-4 data also.
	b) Analysis of LU/LC also 9 want to be part of this c) Some models for forest density also.
	5. Please indicate your knowledge of the following terms with a 🗸 mark
	REDD+ None Somewhat Know very well
	MRV None Somewhat Know very well
	RELNone Somewhat Know very well
	The five pools of carbon in forests None Somewhat Know very well
	6. In your current position will you be supporting State-Level efforts to measure, monitor and report forest carbon (*)?
	NoYes
	<ol><li>If you were at the initial introductory training at FSI, Dehra Dun, in June 2014, please comment on the utility of the first training and what you hope to learn as a continuation in this training.</li></ol>
	Yes I was there in FSI Training. and the model which was discussed at that Time "MSAVI" was
	which was discussed at that Time "MSAVI" was
t	good but 9 mant to continue with LISS-S and LISS-Yalo
	NAME: Aparona Duinedi (MPFD)
	Thank you for taking time to attend this seven day training. We know you time is valuable and we will do everything possible to make this training useful to you professionally and personally.
	Sincerely,
	The Forest-PLUS Training Team

FOREST-PLUS TRAINING IN REMOTE SENSING OF FOREST CARBON Bhopal Madhya Pradesh   5 - 11 December 2014
PRE-TRAINING SURVEY
INSTRUCTIONS: PLEASE COMPLETE ALL QUESTIONS BELOW.
1. For each item below please indicate your level of experience and knowledge with a $\checkmark$ mark
Satellite Remote Sensing Analysis using Medium-Resolution, Multi-Band Optical Data
NoneSomeAverageAbove Average 'Expert
Geographic Information Systems (GIS) AnalysesNoneSomeAverageAbove AverageExpert
Field Forestry – Plot Inventory Methods
NoneSomeAverageAbove AverageExpert
Methods for Measuring Forest Biomass and Carbon
None Average Above Average Expert
2. For each software item listed below please indicate your level of experience with a ✓ mark
ERDAS Imagine None Some Average Extensive
ArcMAP None Some Average Extensive .
3. Using the space below please describe what your expectations are from the training.

1	
Cast	
	TROM THE AMERICAN PEOPLE
1	<ol><li>Please list 2 or 3 specific interests related to geospatial analyses and measuring/monitoring of forest carbon that you would like to see covered in this training.</li></ol>
	a)
1	b)
	c)
	5. Please indicate your knowledge of the following terms with a ✓ mark
	REDD+ None Somewhat Know very well
	MRVNoneSomewhatKnow very well
	REL None Somewhat Know very well
	The five pools of carbon in forests None Somewhat Know very well
	6. In your current position will you be supporting State-Level efforts to measure, monitor and report forest carbon (*)?
	7. If you were at the initial introductory training at FSI, Dehra Dun, in June 2014, please comment on the utility of the first training and what you hope to learn as a continuation in this training.
	NO. it's my first training.
	NAME: Mrs. Veene Malviya
	Thank you for taking time to attend this seven day training. We know you time is valuable and we will do everything possible to make this training useful to you professionally and personally.
	Sincerely,
	The Forest-PLUS Training Team

1	FROM THE AMERICAN PEOPLE INDIA
	FOREST-PLUS TRAINING IN REMOTE SENSING OF FOREST CARBON Bhopal Madhya Pradesh   5 - 11 December 2014
	PRE-TRAINING SURVEY
	INSTRUCTIONS: PLEASE COMPLETE ALL QUESTIONS BELOW.
	1. For each item below please indicate your level of experience and knowledge with a ✓ mark
	Satellite Remote Sensing Analysis using Medium-Resolution, Multi-Band Optical Data
	None Some Average Above Average Expert
	Geographic Information Systems (GIS) Analyses
	NoneSomeAverageAbove AverageExpert
	Field Forestry – Plot Inventory Methods
	None Some Average Above Average Expert
	Methods for Measuring Forest Biomass and Carbon
	NoneSomeAverageAbove AverageExpert
	2. For each software item listed below please indicate your level of experience with a 🗸 mark
	ERDAS Imagine None Some Average Extensive
	ArcMAP None, Some Average.
	3. Using the space below please describe what your expectations are from the training. To learn about advance provise modeling approach to charge in Carbon contat in forest strate

A LICALD	
(=)USAID	INDIA
FROM THE AMERICAN PEOP	LE I
4. Please list 2 or 3 specific in	terests related to geospatial analyses and est carbon that you would like to see covered in this training.
Escent Dewalty	praction with associated Carbon
b) Field Samp	ing intensity & no thodology to calture
a Carlom du	ing intensity & methodology to capture
4P	9
5 Please indicate your knowl	edge of the following terms with a ✓ mark
REDD+	None Somewhat
MRV	NoneSomewhatKnow very well
REL	NoneSomewhatKnow very well
	ts None Somewhat Know very well
	ll you be supporting State-Level efforts to measure, monitor
and report forest carbon (√)?	No Yes
7 Manu mans at the initial int	roductory training at FSI, Dehra Dun, in June 2014, please
comment on the utility of the	first training and what you hope to learn as a continuation in
this training.	
-	
NAME: Ankit Raida	+-
Thank you for taking time to att will do everything possible to m	end this seven day training. We know you time is valuable and we take this training useful to you professionally and personally.
Sincerely,	
The Forest-PLUS Training Team	*
· · · · · ·	

1	
	FOREST-PLUS TRAINING IN REMOTE SENSING OF FOREST CARBON
	Bhopal Madhya Pradesh   5 - 11 December 2014
	PRE-TRAINING SURVEY
	INSTRUCTIONS: PLEASE COMPLETE ALL QUESTIONS BELOW.
	1. For each item below please indicate your level of experience and knowledge with a 🗸 mark
	Satellite Remote Sensing Analysis using Medium-Resolution, Multi-Band Optical Data
	NoneAverageAbove AverageExpert
	Geographic Information Systems (GIS) Analyses
	NoneSomeAverageAbove AverageExpert
	Field Forestry - Plot Inventory Methods
	None Some Average Above Average Expert
	Methods for Measuring Forest Biomass and Carbon
	None Some Average Above Average Expert
L	<ol> <li>For each software item listed below please indicate your level of experience with a          mark</li> </ol>
	ERDAS Imagine None Some Average Extensive
	ArcMAP None Some Average Extensive
	Averageextensive
	3. Using the space below please describe what your expectations are from the training.
	9 am looking forward to learne the
	tenhnique for cachon mapping by using Remote Surving date and modeling while you developed for calculating calefor from bases.
	using Resolute surring date and modeling
	when you developed for calculating caleda
	wheels you developed for calculating call

12	
EROM TH	
maneuringlas	2 or 3 specific interests related to geospatial analyses and mitoring of forest carbon that you would like to see covered in this training.
a) frace	tional cover classifiertion of sale ton experience of models to calculate the and from sale of the sal
b) Hand	on experience of models, to calculate of
c)	Carton from satelle
1	
5. Please indi	cate your knowledge of the following terms with a $\checkmark$ mark
REDD+	None Somewhat Know very well
MRV	None Somewhat Know very well
REL	of carbon in forestsNoneSomewhatKnow very well
The five pools of	of carbon in forests None Somewhat Know very well
	rent position will you be supporting State-Level efforts to measure, monitor rest carbon (✔)?
	NoYes
7. If you were a comment on the this training.	at the initial introductory training at FSI, Dehra Dun, in June 2014, please he utility of the first training and what you hope to learn as a continuation in
	was part a Dehra dun training
and s	was part of Dehra dun fraining of good exposes on erzas Indigne un the model and hopefull & vies I com
to 81	un the model and hopefull I will lear
non	In this training cerion
	V .
NAME:	AJNETSM LUMMR HPFOREST. SNIML
	taking time to attend this seven day training. We know you time is valuable and we ing possible to make this training useful to you professionally and personally.
Sincerely,	
The Forest-PLU	JS Training Team

4	
	FOREST-PLUS TRAINING IN REMOTE SENSING OF FOREST CARBON Bhopal Madhya Pradash   5 - 11 December 2014
	PRE-TRAINING SURVEY
	INSTRUCTIONS: PLEASE COMPLETE ALL QUESTIONS BELOW.
	1. For each item below please indicate your level of experience and knowledge with a $\checkmark$ mark
	Satellite Remote Sensing Analysis using Medium-Resolution, Multi-Band Optical Data
34	NoneSomeAverageAbove AverageExpert .
	Geographic Information Systems (GIS) Analyses
	NoneSomeAverageAbove AverageExpert
	Field Forestry - Plot Inventory Methods
	None Some Average Above Average Expert
	Methods for Measuring Forest Biomass and Carbon
	NoneAverageAbove AverageExpert
	2. For each software item listed below please indicate your level of experience with a $\checkmark$ mark
	ERDAS Imagine None Some Average Extensive
	ArrMAPNoneSomeAverageExtensive .
	3. Using the space below please describe what your expectations are from the training.
	This is a good training to have we by Pr and Ris in
	Caubon mapping we a tope after this bainning we lian there is use this technique to identify carbon.

INDIA FROM 4. Please list 2 or 3 specific interests related to geospatial analyses and measuring/monitoring of forest carbon that you would like to see covered in this training. a) Inactical dention should include to calculate aralysia autru AGUS b) The from Ra way to c) What 11 Carbon without the Calculat 13 hele These all RA should be include the training 10 5. Please indicate your knowledge of the following terms with a 🗸 mark REDD+ None \_\_\_\_Somewhat \_\_ Know very well MRV Somewhat Know very well None REL None Somewhat Know very well The five pools of carbon in forests None Somewhat Know very well 6. In your current position will you be supporting State-Level efforts to measure, monitor and report forest carbon (\*)? No Yes 7. If you were at the initial introductory training at FSI, Dehra Dun, in June 2014, please comment on the utility of the first training and what you hope to learn as a continuation in this training. In to How thing NAME: Thank you for taking time to attend this seven day training. We know you time is valuable and we will do everything possible to make this training useful to you professionally and personally. Sincerely, The Forest-PLUS Training Team

	USAID INDIA
dera-	
FORE	EST-PLUS TRAINING IN REMOTE SENSING OF FOREST CARBON al Madhya Pradesh   5 - 11 December 2014
	POST-TRAINING SURVEY
INSTR	RUCTIONS: PLEASE COMPLETE ALL QUESTIONS BELOW.
	or each item below please ✓ one, "With this training my level of knowledge and skill w ect to
Satel	lite Remote Sensing Analysis using Medium-Resolution, Multi-Band Optical Data
	Stayed the same Increased Somewhat Increased Significantly
Geog	raphic Information Systems (GIS) Analyses
	Stayed the same Increased Somewhat Increased Significantly
Field	Forestry - Plot Inventory Methods
_	_Stayed the same Increased Somewhat Increased Significantly
Meth	nods for Measuring Forest Biomass and Carbon
-	_ Stayed the same Increased Somewhat Increased Significantly
2. F	or each item below please ✓ one; Overall was the training provided useful to you
	fessionally Not at all Somewhat Yes
	sonallyNot at allSomewhatYes
3. F	or each item below please 🗸 one; With respect to your expectations for the training
Ove	rall knowledge sharing and transfer Lower Met Exceeded
Ren	note Sensing Tool Lower Met Exceeded
Met	chods for Mapping Forest Carbon Lower Met Exceeded
Car	bon Accounting Principles and Methods Lower Met Exceeded
	ining Format, Modality Lower Met Exceeded

	THE PARTY OF THE P
	4. Please provide comments about
	The strengths of the training. The way of teaching, lab and field visits organisation and pleasant accomposation, transportation.
	Areas of improvement for the training Proper site specific field visits,
	to do practicum.
	5. For each item below please ✓ one: Do you feel your knowledge of the following terms a) REDD+ Remained the Same Increased Somewhat Increased Significantly
Not b	nughb) MRV Remained the Same Increased Somewhat Increased Significantly
EFS ITS'	c) REL CREMAINED Remained the Same Increased Somewhat Increased Significantly d) The five pools of carbon in forests Remained the Same Increased Somewhat
	Increased Significantly
	6. Please provide any additional comments or suggestions for future training
	More number of computers and softwares, few more days, requires
	good specific field visits, and also about food, & require ERDAS & the M
	7. Are you interested in additional advanced training from Forest-PLUS7 No Yes
	If yes, in what specific areas? modeling on strate to estimate the
	pixel level carbon estimation, And also fire tuning and application of other models which are not taught due to time combrant.
	NAME: BORAIAH, K.T.
	Thank you again for participating in the Forest-PLUS training. We hope that it has been personally and professionally useful.
	Sincerely,
	The Forest-PLUS Training Team

AT MALE	USAID INDIA
	FOREST-PLUS TRAINING IN REMOTE SENSING OF FOREST CARBON
	Bhopal Madhya Pradesh   5 – 11 December 2014
	POST-TRAINING SURVEY
	INSTRUCTIONS: PLEASE COMPLETE ALL QUESTIONS BELOW.
	<ol> <li>For each item below please ✓ one, "With this training my level of knowledge and skill with respect to</li> </ol>
	Satellite Remote Sensing Analysis using Medium-Resolution, Multi-Band Optical Data
	Stayed the sameIncreased SomewhatIncreased Significantly
	Geographic Information Systems (GIS) Analyses
	Stayed the sameIncreased SomewhatIncreased Significantly
	Field Forestry - Plot Inventory Methods
	Stayed the sameIncreased SomewhatIncreased Significantly
	Methods for Measuring Forest Biomass and Carbon
	Stayed the sameIncreased SomewhatIncreased Significantly
	2. For each item below please ✓ one; Overall was the training provided useful to you
	Professionally Not at all Somewhat Yes
	Personally Not at all Somewhat Yes
	3. For each item below please ✓ one; With respect to your expectations for the training
	Overall knowledge sharing and transfer LowerMet Exceeded
	Remote Sensing Tool Lower Met Exceeded
	Methods for Mapping Forest Carbon Lower Met Exceeded
	Carbon Accounting Principles and Methods Lower Met Exceeded
	Training Format, Modality Lower Met Exceeded

(	FROM THE AMERICAN PEOPLE INDIA
	4. Please provide comments about The strengths of the training: - A.S. my first training on forest-PLUS 
	Areas of improvement for the training:
	<ul> <li>5. For each item below please ✓ one: Do you feel your knowledge of the following terms</li> <li>a) REDD+ Remained the Same Increased Somewhat Increased Significantly</li> <li>b) MRV Remained the Same Increased Somewhat Increased Significantly</li> <li>c) REL Remained the Same Increased Somewhat Increased Significantly</li> <li>d) The five pools of carbon in forests Remained the Same Increased Somewhat Increased Somewhat</li></ul>
	7. Are you interested in additional advanced training from Forest-PLUS7 No Yes If yes, in what specific areas?
	NAME: Veena Melviya Thank you again for participating in the Forest-PLUS training. We hope that it has been personally
	and professionally useful. Sincerely,
	The Forest-PLUS Training Team

FROM THE AMERICAN PEOPLE
FOREST-PLUS TRAINING IN REMOTE SENSING OF FOREST CARBON Bhopal Madhya Pradesh   5 - 11 December 2014
onopar pradulya cradesn   5 - 11 December 2014
POST-TRAINING SURVEY
INSTRUCTIONS: PLEASE COMPLETE ALL QUESTIONS BELOW.
<ol> <li>For each item below please ✓ one, "With this training my level of knowledge and skill with respect to</li> </ol>
Satellite Remote Sensing Analysis using Medium-Resolution, Multi-Band Optical Data
Stayed the sameIncreased SomewhatIncreased Significantly
Geographic Information Systems (GIS) Analyses
Stayed the same Increased Somewhat Increased Significantly
Field Forestry – Plot Inventory Methods
Stayed the same Increased Somewhat Increased Significantly
Methods for Measuring Forest Biomass and Carbon
Stayed the same Increased Somewhat Increased Significantly
2. For each item below please ✓ one; Overall was the training provided useful to you
Professionally Not at all Somewhat Ves
Personally Not at all Somewhat Yes
3. For each item below please ✓ one; With respect to your expectations for the training
Overall knowledge sharing and transfer Lower Met Exceeded
Remote Sensing Tool
Methods for Mapping Forest Carbon Lower Met Exceeded
Carbon Accounting Principles and MethodsLowerMetExceeded
Training Format, Modality Lower Met Exceeded

SAID INDIA 4. Please provide comments about ... The strengths of the training: The strengths of the training was models Endas Imagine which were discussed briefly and technical discussions on good Areas of improvement for the training()) Planse, increase Some more things in terms at Edas tools and in also (2) Please prepare these with HRST al models 01 5. For each item below please v' one; Do you feel your knowledge of the following terms ... Remained the Same \_\_\_\_ Increased Somewhat \_\_\_\_\_ Increased Significantly a) REDD+ Kemained the Same \_\_\_\_ Increased Somewhat \_\_\_\_ Increased Significantly b) MRV c) REL Remained the Same \_\_Increased Somewhat \_\_\_\_ Increased Significantly d) The five pools of carbon in forests \_\_\_\_\_ Remained the Same \_\_\_\_\_ Increased Somewhat Lincreased Significantly 6. Please provide any additional comments or suggestions for future training Please Try to provide the accomadation in training campus so that we can use the the morean 7. Are you interested in additional advanced training from Forest-PLUS? No \ If yes, in what specific areas? In Forest biomass Inventory abeing with instrument and In Erdas parna Dwivedi NAME: Thank you again for participating in the Forest-PLUS training. We hope that it has been personally and professionally useful. Sincerely, The Forest-PLUS Training Team -

USAID INDIA
FOREST-PLUS TRAINING IN REMOTE SENSING OF FOREST CARBON Bhopal Madhya Pradesh   5 - 11 December 2014
POST-TRAINING SURVEY
INSTRUCTIONS: PLEASE COMPLETE ALL QUESTIONS BELOW.
<ol> <li>For each item below please</li></ol>
Stayed the sameIncreased SomewhatIncreased Significantly
Geographic Information Systems (GIS) Analyses
Stayed the same Increased Somewhat Increased Significantly
Field Forestry - Plot Inventory Methods
Stayed the same Increased Somewhat Increased Significantly
Methods for Measuring Forest Biomass and Carbon
Stayed the sameIncreased SomewhatIncreased Significantly
2. For each item below please ✓ one; Overall was the training provided useful to you
Professionally Not at all SomewhatYes
Personally Not at all Somewhat Yes
3. For each item below please 🖌 one; With respect to your expectations for the training
Overall knowledge sharing and transfer Lower Met Exceeded
Remote Sensing Tool Lower Met
Methods for Mapping Forest Carbon Lower MetExceeded
Carbon Accounting Principles and Methods Lower MetExceeded
Training Format, Modality Lower Met Exceeded

4. Please provide comments about ... The strengths of the training: 11 applea and Areas of improvement for the training and En. mall Plot sampline where 5. For each item below please 🗸 one; Do you feel your knowledge of the following terms . derins 514 a) REDD+ Remained the Same Increased Somewhat Increased Significantly b) MRV Remained the Same Increased Somewhat \_\_\_\_\_ Increased Significantly c) REL Remained the Same Increased Somewhat \_\_\_\_ Increased Significantly d) The five pools of carbon in forests Remained the Same Increased Somewhat Increased Significantly 6. Please provide any additional comments or suggestions for future training suggesto ramme war panel m plot Sampling -000 7. Are you interested in additional advanced training from Forest-PLUS? If yes, in what specific areas? ease mode develop NAME: RATNEESY KUMMI Thank you again for participating in the Forest-PLUS training. We hope that it has been personally and professionally useful. Sincerely. The Forest-PLUS Training Team

		USAID FROM THE AMERICAN PEOPLE	INDIA
--	--	-----------------------------------	-------

FOREST-PLUS TRAINING IN REMOTE SENSING OF FOREST CARBON Bhopal Madhya Pradesh | 5 - 11 December 2014

POST-TRAINING SURVEY

INSTRUCTIONS: PLEASE COMPLETE ALL QUESTIONS BELOW.

	using Medium-Re	solution, M	ulti-Band Op	tical Data
Stayed the same Inc				
Geographic Information Systems				
Stayed the same Inc	reased Somewhat	Inc	reased Signi	ficantly
Field Forestry - Plot Inventory Me	rthods			2.7) ++ (C.K.
Stayed the same Incr	reased Somewhat	Inc	reased Signi	ficantly
Methods for Measuring Forest Bio	mass and Carbon			
Stayed the same Incr	eased Somewhat		reased Signi	ficantly
2. For each item below please 🖌	one; Overall was	the traini	ng provided	useful to you
	Somewhat			
Personally Not at all	Somewhat	Ye	5	
				1.1
	one; With respec	t to your e	xpectations	for the training
<ol> <li>For each item below please ✓</li> </ol>	CHOOLE STOCKED IN THE REPORT OF			tot one concerning to
<ol> <li>For each item below please</li></ol>				Exceeded
Overall knowledge sharing and tra		_Lower	Met	Exceeded
	nsfer	_Lower	Met	
Overall knowledge sharing and tra Remote Sensing Tool	nsfer	_ Lower _ Lower _ Lower	Met _	Exceeded Exceeded

	HOM THE AMERICAN PEOPLE
	4. Please provide comments about The strengths of the training: The fours on medels f new methods rotter
	The strengths of the training: The fours on mounts of the fours of the training of the trainin
	aticking to trok. Special thanks to Dr. Jong & LORA for their effort. Nice internaction with officers of different states.
	Areas of improvement for the training: Printed material manuals for complete
	procedures, modeller syntax and have to write codes on the
	modeller (specially GRDAS).
	5. For each item below please ✓ one: Do you feel your knowledge of the following terms
	a) REDD+ Remained the Same Increased Somewhat' Increased Significantly
	b) MRV Remained the Same Increased Somewhat Increased Significantly
	c) REL Remained the Same Increased Somewhat Increased Significantly
	d) The five pools of carbon in forests
	Increased Significantly
	6. Please provide any additional comments or suggestions for future training
	The same stated above for improvement & may be extending !
	training duration of field trip work.
	7. Are you interested in additional advanced training from Forest-PLUS? No Yes
	If yes, in what specific areas? Biemen, carbon estimation f
	biodivensity.
	0
	NAME: Mr. (1r.) Abhishek Banerjee
	Thank you again for participating in the Forest-PLUS training. We hope that it has been personally and professionally useful.
	Sincerely,
	The Forest-PLUS Training Team.
1	

1 Mil	
	FROM THE AMERICAN PEOPLE
	FOREST-PLUS TRAINING IN REMOTE SENSING OF FOREST CARBON Bhopal Madhya Pradesh   5 - 11 December 2014
	POST-TRAINING SURVEY
	INSTRUCTIONS: PLEASE COMPLETE ALL QUESTIONS BELOW.
	· ·
*	1. For each item below please ✓ one, "With this training my level of knowledge and skill with respect to
	Satellite Remote Sensing Analysis using Medium-Resolution, Multi-Band Optical Data
	Stayed the same Increased Somewhat Increased Significantly
	Geographic Information Systems (GIS) Analyses
	Stayed the same Increased Somewhat
	Field Forestry - Plot Inventory Methods
	Stayed the sameIncreased SomewhatIncreased Significantly
	Methods for Measuring Forest Biomass and Carbon
	Stayed the same Increased Somewhat Increased Significantly
	2. For each item below please 🖌 one; Overall was the training provided useful to you
	Professionally Not at all Somewhat Yes
	Personally Not at all Somewhat Yes
	3. For each item below please 🖌 one: With respect to your expectations for the training
	Overall knowledge sharing and transfer Lower Met Exceeded
	Remote Sensing Tool Met Exceeded
	Methods for Mapping Forest Carbon Lower Met Exceeded
	Carbon Accounting Principles and Methods Lower Met
	Training Format, Modality Lower Met Exceeded

ID INDIA 4. Please provide comments about ... The strengths of the training: no be Areas of improvement for the training 0 DHUVE the knowledge abo Para 5. For each item below please 🖌 one; Do you feel your knowledge of the following terms ... a) REDD+ Remained the Same \_\_\_\_Increased Somewhat \_\_\_\_ Increased Significantly b) MRV Remained the Same \_\_\_\_\_Increased Somewhat \_\_\_\_ \_ Increased Significantly c) REL Remained the Same Increased Somewhat \_\_\_\_\_ \_ Increased Significantly d) The five pools of carbon in forests Remained the Same Increased Somewhat creased Significantly 6. Please provide any additional comments or suggestions for future training erminand Wa VPAU al WO again & 42 MMINES icture. 7. Are you interested in additional advanced training from Forest-PLUS? If yes, in what specific areas? 9.000 Inaining again AMIT RANA NAME: \_ Thank you again for participating in the Forest-PLUS training. We hope that it has been personally and professionally useful. Sincerelytmit and The Forest-PLUS Training Team

and and	FROM THE AMERICAN PEOPLE INDIA
	FOREST-PLUS TRAINING IN REMOTE SENSING OF FOREST CARBON Bhopal Madhya Pradesh   5 – 11 December 2014
	POST-TRAINING SURVEY
	INSTRUCTIONS: PLEASE COMPLETE ALL QUESTIONS BELOW.
	1. For each item below please ✓ one, "With this training my level of knowledge and skill with respect to
	Satellite Remote Sensing Analysis using Medium-Resolution, Multi-Band Optical Data
	Stayed the same Increased Somewhat Increased Significantly
	Geographic Information Systems (GIS) Analyses
	Stayed the same U Increased Somewhat Increased Significantly
	Field Forestry - Plot Inventory Methods
	Stayed the same Increased Somewhat Increased Significantly
	Methods for Measuring Forest Biomass and Carbon
	Stayed the same Increased Somewhat Increased Significantly
	2. For each item below please ✓ one; Overall was the training provided useful to you
	Professionally Not at all Somewhat Yes
	Personally Not at all Somewhat Yes
	3. For each item below please ✓ one; With respect to your expectations for the training
	Overall knowledge sharing and transfer Lower Met Exceeded
	Remote Sensing Tool Lower Met Exceeded
	Methods for Mapping Forest Carbon Lower Met Exceeded
	Carbon Accounting Principles and Methods LowerMet Exceeded


100	
	FROM THE AMERICAN PEOPLE
	4. Please provide comments about
	The strengths of the training: The leading method was
	pall our questions with it in helped to
	Areas of improvement for the training:
	would be letter.
	5. For each item below please ✓ one: Do you feel your knowledge of the following terms
	a) REDD+ Remained the Same Increased Somewhat Increased Significantly
	b) MRV Remained the Same Increased Somewhat Increased Significantly
	c) REL Remained the Same Increased Somewhat Increased Significantly
	d) The five pools of carbon in forests Remained the Same Increased Somewhat
	Increased Significantly
	6. Please provide any additional comments or suggestions for future training
	7. Are you interested in additional advanced training from Forest-PLUS? No Yes If yes, in what specific areas? hestimation of biomars and
	in yes, in what specific areas? In the manion of ocomars on
	arbon using SAR data / FAR data analys
	NAME: MAHADEUASWAMY. B
	Thank you again for participating in the Forest-PLUS training. We hope that it has been personally
	and professionally useful.
	Sincerely,
	The Forest-PLUS Training Team '

AL INC.	USAID INDIA
	FOREST-PLUS TRAINING IN REMOTE SENSING OF FOREST CARBON Bhopal Madhya Pradesh   5 - 11 December 2014
	POST-TRAINING SURVEY
	INSTRUCTIONS: PLEASE COMPLETE ALL QUESTIONS BELOW.
	1. For each item below please ✓ one, "With this training my level of knowledge and skill w respect to
	Satellite Remote Sensing Analysis using Medium-Resolution, Multi-Band Optical Data
	Stayed the same Increased Somewhat Increased Significantly
	Geographic Information Systems (GIS) Analyses
	Stayed the same Increased Somewhat Increased Significantly Field Forestry – Plot Inventory Methods
	Stayed the sameIncreased SomewhatIncreased Significantly
1	Methods for Measuring Forest Biomass and Carbon
	Stayed the same Increased Somewhat Increased Significantly
1	2. For each item below please ✓ one; Overall was the training provided useful to you
1	Professionally Not at all Somewhat Yes
F	Personally Not at all Somewhat Yes
3	. For each item below please ✓ one; With respect to your expectations for the training
0	Iverall knowledge sharing and transferLowerMetExceeded
	emote Sensing Tool Lower Met Exceeded
	Iethods for Mapping Forest Carbon     Lower     Met     Exceeded       arbon Accounting Principles and Methods     Lower     Met     Exceeded
	raining Format, ModalityLowerMetExceeded

1	USAIDINDIA
(a	FROM THE AMERICAN PEOPLE INDIA
	4. Please provide comments about
	The strengths of the training: Ohe way of teaching & field visit.
-	Dhe Remote Sensing Models.
-	Organization pleasent accommediation so training
A	reas of improvement for the training _ Proper site Choisen for field us
-	each should get the computer, Softwines & how time
5	For each item below please 🖌 one; Do you feel your knowledge of the following terms
a)	REDD+ Remained the Same Increased Somewhat V Increased Significantly
b)	MRV Remained the Same V Increased Somewhat Increased Significantly
	KEL Remained the Same 🔛 Increased Somewhat Increased Significantly
d)	The five pools of carbon in forests Remained the Same Increased Somewhat
	Increased Significantly
6.	Please provide any additional comments or suggestions for future training
-	None computere, Software fers more damp, requires
7.	Are you interested in additional advanced training from Forest-PLUS? No Yes
If y	es, in what specific areas? Modelo on Storeta der entire Mo
_	inton, pixel level contras estimation etc
NA	ME: PALANSHATAN K-S
Tha	nk you again for participating in the Forest-PLUS training. We hope that it has been personally professionally useful.
	erely.
	Forest-PLUS Training Team







Lab Work and Field Sessions






















### Forest Type

A unit of vegetation that possesses broad characteristics in physiognomy and structure sufficiently pronounced to permit its differentiation from other such units.

# Forest Type Classification by Champion & Seth (1968)

- Most wedey used crassification system for inde's foreasts
- Forests are classified into 5 major groups (6 in revised classification) based on classific factors
- Major groups dested into 16 type groups based on temperature and menture contents.
- Type groups have been classified into 221 forest types based on location specific clanate factors

MAJOR EPICEFS	TYPE GROUPS	
Maint Tropical Forests	Weight Tropical Well Earlywork Scratte Onco School a Neth Diargount Fronds Network Tropical Metal Diargount Fronds	SUB GROUPS
Dry Tropical Forests	Broug & Calling and Strang Tonako Group & Deglad Dep Sandana Conate Broug & Deglad Stran Franks	Lagap-12 No.
Mantana Temperato Peresta	Brown Children Carlow press Foreitz Droug & Boutern Saltrachar Browner Hit Foreitz	
Mentane Subrepical Poreste	Deng S Salespini Pro Franke Roug TO Schropick Dy Katgami Sende Deng H Hostern V& Schouse Franke	mores
Sub Alpine Forests	Group 12 Winninger Mild Tergenite Foreits Drose 12 Hondinger fry Tergenite Foreits Word-36 for Aster Foreits	Types - 333 Nes.
Alpino Scrub	Group 10 Marit Aprila Tonyo Diriagi 10 Dia Aprila Barak	



## Forest Type Mapping of India's Forests

### Objectives

- Preparation of district wave tonest type maps of the entire country as 1 50,000 scale
- Freparation of a detailed report on forest type mapping of the country using the clear/cation by Champion and Settl
- Publication of an atlas depicting the torest type maps for different regions, States & Ufis of India

# Expected Output A detailed report on twestitype mapping Forest type maps of the entire country at 150,000 scele and larger Allases othered type for different segions, States & UTs of Indue Time Frame 3 years from the date of sanction of proposal

District as unit of mapping

(date of sometron - toP Clecotrone, 2004)

#### Chronology of the Project . Meeting of the Task Team on Forest Type Mapping and Forest Density Classification under NNPMS Programme - 10th April 2003 + 19<sup>th</sup> Meeting of the NNRMS Standing Committee of Bio-resources and Environmentander the Championship of the Secretary, NoEF, GOI - 31# December, 2003 . Project Proposal submitted to the MoEF - 0" Jan, 2004 +Expert Consultation on 'Forest Type Mapping of Indiate Forests - 19<sup>th</sup> March, 2004 + Project Sanctioned - 18th Dec. 2004 + 1<sup>st</sup> Meeting of Steering Committee - 20<sup>th</sup> May, 2005 + 2<sup>rd</sup> Meeting of Steering Committee - 7<sup>th</sup> Nevember, 2005

- +Mid -Terra Review Workshop 314 Jan. 2006
- + 3<sup>th</sup> Meeting of Divering Contribute 11th September, 2000
- + 4\* Meeting of Divering Controltes 6th November, 2007

#### 1<sup>#</sup> Meeting of the Steering Committee (20# Miley, 2005)

#### Recommendations

- . The project to be completed within the pre-scribed time frame ( e. 31-03-07 «Reference map of all forested dativits to be carepleted by Octaber, 2005 · Entire ground suttory work should be completed by Aug. 2008. -Implementation schedule for all major activities should be faultiest +Addboxic requirement of PistS laith for procurement of additional setellitie data
- and IE GPB sets by way of reappropriation within the conclonest used of the project as group said by P.51 to be considered by the Mid2P for section. He photony of the loadget should be done by the P.D. when total conclusied autory
- +FSI should ensure quality of the work and tor proposed complians eternaty of ground traffing should be appropriately worked out

# 2<sup>nd</sup> Steering committee Meeting

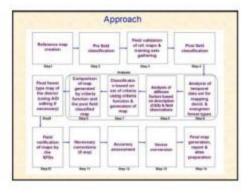
#### Recommendations.

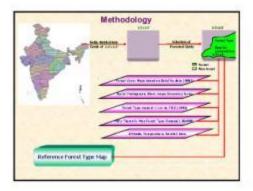
- Completion of project on time than 6
   Reference Map of all throated districts to be completed by Oct 2005.
- Ground truthing should be completed by Aug 2008
   Implementation schedule for all activities should be finalized
- Fe phasing of the budget to be done.
   Annimum of 80% accuracy is to be amed for the final output.
- . Before the findiging the maps, volidation of the same by the BFOs to be ensided
- + Abladem revew workshop of the project should be organized.
- preforably by the end of Jan 700. + To expedite pround truthing work a value is may be produced under the project.

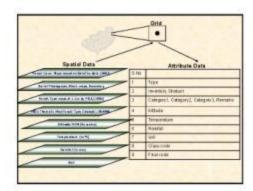
#### Recommendations of Review Workshop [51# Jas 7886]

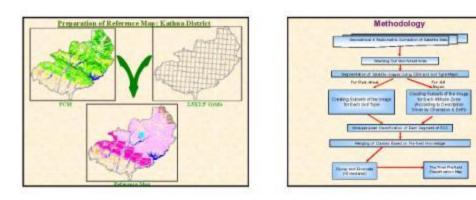
- There is an urgent need for preparation of a Working Manual doomting objectives of the project, its ubity methodology in debit with examples of different areas needing slightly different approach, projection system to be used and tablase adjobat § sub-committee be constructed for preparation of the Working
- A sub-order that the standard of the standard and best bype. They may be shown as plantations only. Output provide be in vector time to as to make them upon in the output provide be in vector time to as to make them upon in the output provide be in vector time.

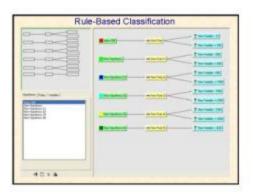
- Loans. Accuracy liver should be provided in the third report. Accuracy liver should be provided in the third report. Project will require extension of time, as it may not be possible to complete the project within acquirated provided towards. The end of the project us that views of SFDs and others soperts are taken before referency the final costs.










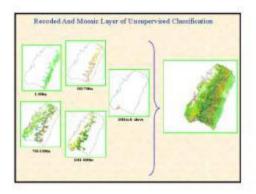


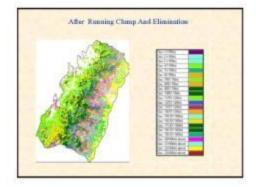


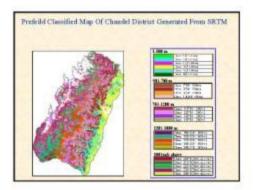





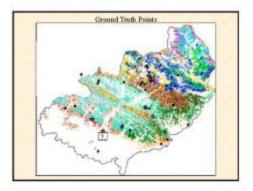




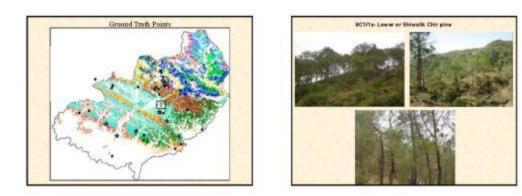






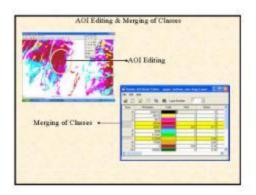








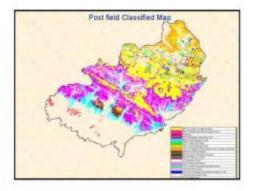


	ATTRIBUTE TABLE	
the second s	Contraction of the second s	1.10
07 -ter 140		
1000 100	14 21 2	1000
Contraction (Sector	CON THE REAL PROPERTY AND INCOME.	100.0000
· Contraction (Sector)	Charles Description	
No. of Concession, Name	A CONTRACTOR OF A CONTRACTOR O	the second s










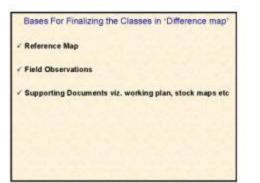


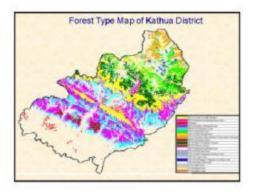


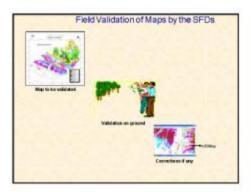
1/9/2015

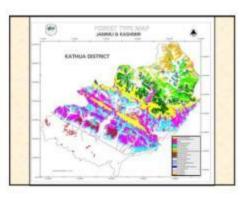
Cipera						Faren Depar
3.84		Alline.	They do	(and	341	
		84.258	Advent 20	-	63=4	1 Hotes: Income live Front 2 Day Excelors: East 1 Agentics Sectors 4 Day Excelors: East 5 arche Front 5 arche 5 arche
2	Dell 1180	1000	11.00	~	Long .	5 Constant Description Table Films 2 Mayner on Description Date Test 2 The singles Antoning Sold Description 4 ASDIE Provide
		249.246	10.00	*	Logo Contraction	1. Mart Scole (Rev) 2. Zul d'al Flave 1. Mart Tak
	-	200.00		41 51 51 51 51	Longe Longe Longe Longe Londy Longe	Hone Recipe Destinator Post Meternet Marcina Food     Since Recipe Destination Post (New York, Rights-rec)     Since Recipe Investigation     Marcinets (Investigation
	-1.24		-	-	and the second	Common Teachings March Constructions     Common Teaching and Honor Constructions     Review/Common and Activities Teachings     Review/Common and Activities     Review/Common Activities     Review Provid     Automatic Provider     Automatic Provid
	+138	1000	-	ALC: N	Red-Creater	L Radio Teste

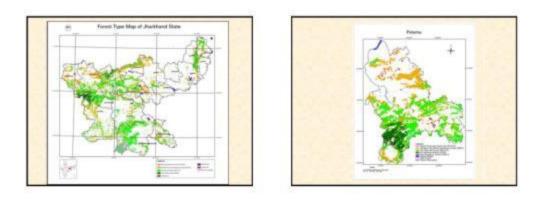


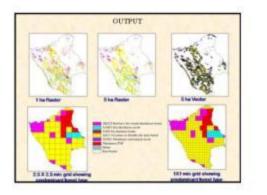














Names of the participants, who took part in the technical session on  $5^{th} - 11^{th}$  December, 2014 and the Dehradun workshop (June 19-20, 2014)

Optical Remote Sensing Workshop / Training: Co-development of Remote Sensing Protocols for Forest Carbon Mapping

Department	Participant Name	Photo	Email id
MSU	Jay Samek (Trainer)		<u>samekjay@msu.edu</u>
lora Ecological Solution	Atri Shaw (Trainer)		atri@ioraecological.com
lora Ecological Solution	Ankit Rawat (Support staff)		ankit@ioraecological.com
lora Ecological Solution	Dr. Santanu Basu (Support staff)		santanu@ioraecological.com
HP Forest Department	Rajneesh Kumar		rajneesh 1327@yahoo.co.in
HP Forest Department	Prashant Gautam		gautamprashant 2512@gmail.c om
HP Forest Department	Amit Rana		<u>ranaamit.gis@gmail.com</u>
MP Forest Department	Aparna Dwivedi		<u>aparna.dwivedi@mpforest.org</u> <u>aparnajmi@gmail.com</u>

MP Forest Department	Veena Malviya	Veena.malviya@mpforest.org
Sikkim forest Department	Karma Sanam Bhutia	<u>rash31bo@yahoo.co.in</u>
Sikkim forest Department	Anjali Sharma (kaushik)	<u>cartographeranjali@gmail.co</u> r
Karnataka forest department	Mahadevaswamy. B	<u>bmdevswamy@gmail.com</u>
Karnataka forest department	Syed Ahmed Shah Hussaini	syedash09@yahoo.co.in
Karnataka forest department	Boraiah K.T	<u>borhs@yahoo.com</u> <u>rfomegaravalli@gmail.com</u>
Karnataka forest department	Palakshaiah. K.S	<u>Palu.ksrsac@gmail.com</u>
	Pradeep Kumar, IFS	pradeepifs@gmail.com
Forest Survey of India	Dr. Sunil Chandra (Trainer)	<u>sunilchandrafsi@gmail.com</u>
Forest Survey of India	Dr. Abhay Saxena (Trainer)	abhayksaxena@gmail.com
Forest Survey of India	Sanjay Kumar Agarwal	sanjayagarwal1865@gmail.co
		m

Forest Survey of India	Sushila Tripathi	<u>sushila.tyagi@gmail.com</u>
Forest Survey of India	Dr. Sharad Goyal	goyalsharad1@rediffmail.com
Forest Survey of India	Arun Kumar Thakur	arun wii@yahoo.co.in
Forest Survey of India	Madhu Bist	<u>m.bist83@gmail.com</u>
Amity Unversity	Abhishek Banerjee	<u>teamanrises@gmail.com</u>

# **U.S. Agency for International Development / India**

American Embassy Shantipath, Chanakyapuri New Delhi 110 021 Tel: +91-11-2419-8000 Fax: +91-11-2419-8612 www.useid.cov/in